STRENGTHENING TOMORROW'S FUTURE



भारतीय सर्वेक्षण विभाग

M. Dharma Raj Additional Surveyor General



The Centre for Survey Training and Map Production, now known as the Indian Institute of Surveying & Mapping(IISM) of Survey of India, was established at Hyderabad on 6 May 1967 under technical assistance from United Nations Development Programme (UNDP).

IISM - BASIC ROLE:

- Basic & Advanced training in the field of Surveyi & Mapping (<u>Geospatial Technologies</u>).
- Short Term courses in the field of Surveying & Mapping (<u>Geospatial Technologies</u>).
- Human Resource Development in this field for <u>Afro-Asian countries.</u>
- Capacity Building in this field for different levels of Officers & Staff of State & Central Govt. Departments and other Public Sector Units.
- Seminars & Workshops on state of art Technology in Surveying and Mapping.


- More than 90 batches of the 2-year courses have passed out since its inception.
- About 30,000 alumni.
- Alumni from other Afro-Asian Countries 600.

IISM - Faculties

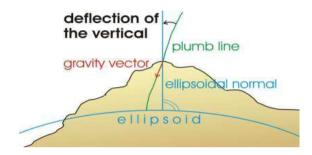
Faculty of Geodesy

- Faculty of Topographical Surveying & LIS
 - Faculty of Photogrammetry & Remote Sensing.
 - Faculty of Cartography, DM & GIS

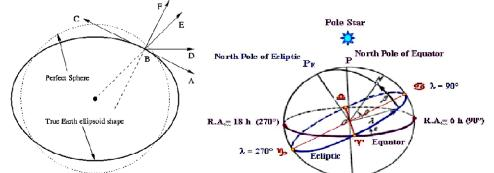




Faculty of Geodesy











Physical & Geometric Geodesy

Geodetic Astronomy Map Satellite Projection Geodesy

Faculty of Topographical Surveying & LIS (TS&LIS)
















Topographical & Cadastral Surveying

Surveying using Conventional and Modern Instruments

Faculty of Photogrammetry & Remote Sensing (P&RS)



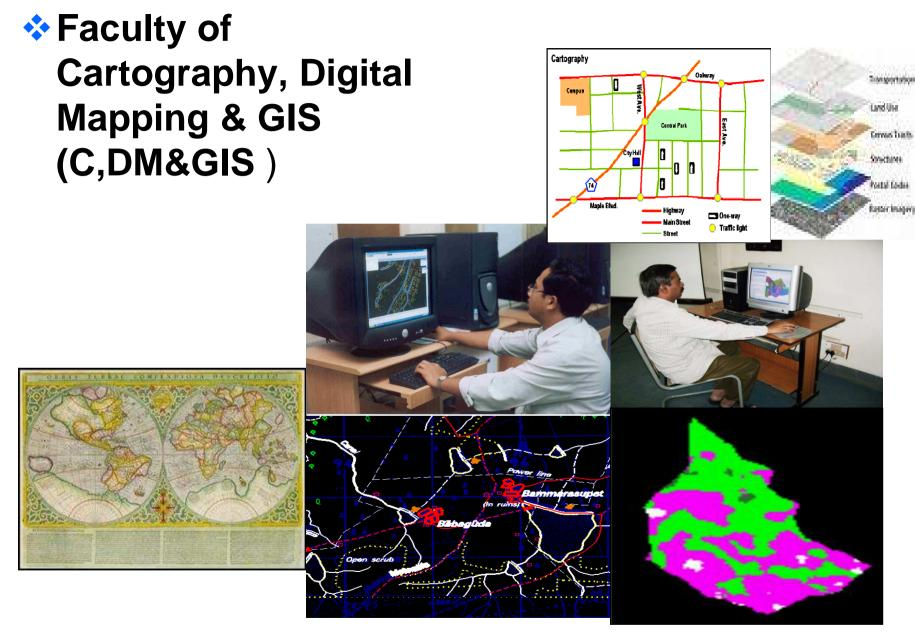






Analogue & Digital Photogrammetry

Satellite Image Processing



Cartography Digital Cartography GIS

Training Modules:

Theory & Demo

Field



Lab **Practical**

Training Courses For Various Programmes:

- Land Resources and Rural Development NLRMP
- Urban Development NUIS
- Natural Resource Management NRDMS and NNRMS
- Disaster Management
- Integrated Coastal Management ICZM
- Infrastructure Development
- National Security For Armed and Para-Military Forces

Syllabus / Subjects:

- TOPOGRAPHICAL SURVEY
- GEODESY
- CARTOGRAPHY
- •GEOGRAPHIC INFORMATION SYSTEMS
- MAP REPRODUCTION
- DIGITAL MAPPING
- PHOTOGRAMMETRY & REMOTE SENSING
- APPLIED MATHEMATICS AND ADJUSTMENT COMPUTATION
- MANAGEMENT SCIENCE
- ENGINEERING SURVEY
- CADASTRAL SURVEY

Various Training Programmes:

Academic Courses (In collaboration with JNTU, Hyderabad)



Specialised / Short Term courses

Fundamental of Survey Engineering -- 12 Weeks Control Survey by GPS and Total Station -- 8 Weeks Map Updation by Mobile Mapping -- 2 Weeks **Digitisation of Cartographic Documents** -- 10 Weeks **GIS Applications** -- 11 Weeks **Digital Photogrammetry & Remote Sensing** ---____

Cadastral Survey Office Management Office Procedures

Seminar/Workshops

GIS and modern trends in Mapping	1 Week
GPS and Total station Concept & applications -	1 Week
Datum, Coordinate System ,Map Projection	1 Week
Photogrammetry for Policy makers	1 Week
Modern Survey instruments	1 Week

10 Weeks

9 Weeks

6 Weeks

6 Weeks

M. Tech(Geomatics) Syllabus:

1st SEMESTER:

- 1.1 Topographical Surveying and Mapping
- 1.2 Introduction to Geodesy
- 1.3 Elements of Photogrammetry
- 1.4 Remote Sensing
- 1.5 Object Oriented Programming System & DBMS for GIS
- 1.6 Lab on OOPS & DBMS
- 1.7 Lab on Photogrammetry Remote Sensing

2nd SEMESTER:

- 2.1 Digital Photogrammetry
- 2.2 Advanced Geodesy
- 2.3 Geographical Information System (GIS), Spatial Analysis and Modelling
- 2.4 Digital Cartography, Visualization and Web GIS
- 2.5 Project Management and Organizational Development Lab
- 2.6 Geodesy, Surveying and Geomatics Labs

3rd SEMESTER:

3.1 Elective I

- Spatial Data Infrastructures
- Cadastre & Land Administration
- Natural Resource and Disaster Management
- Water Resource Management

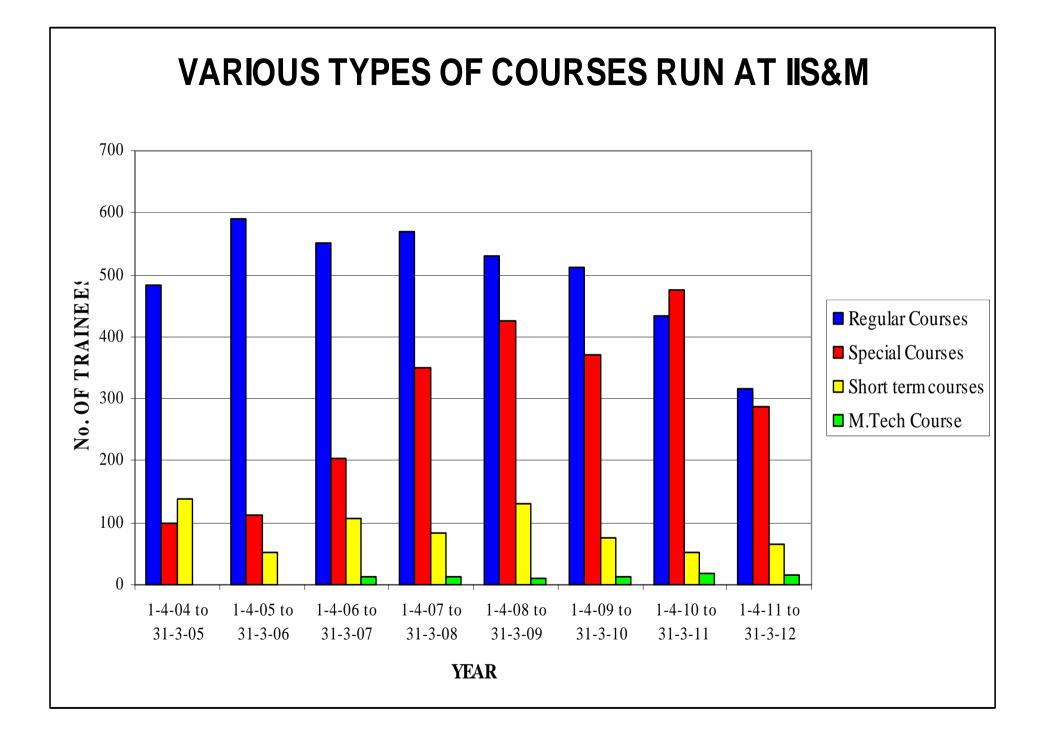
3.2 Elective II

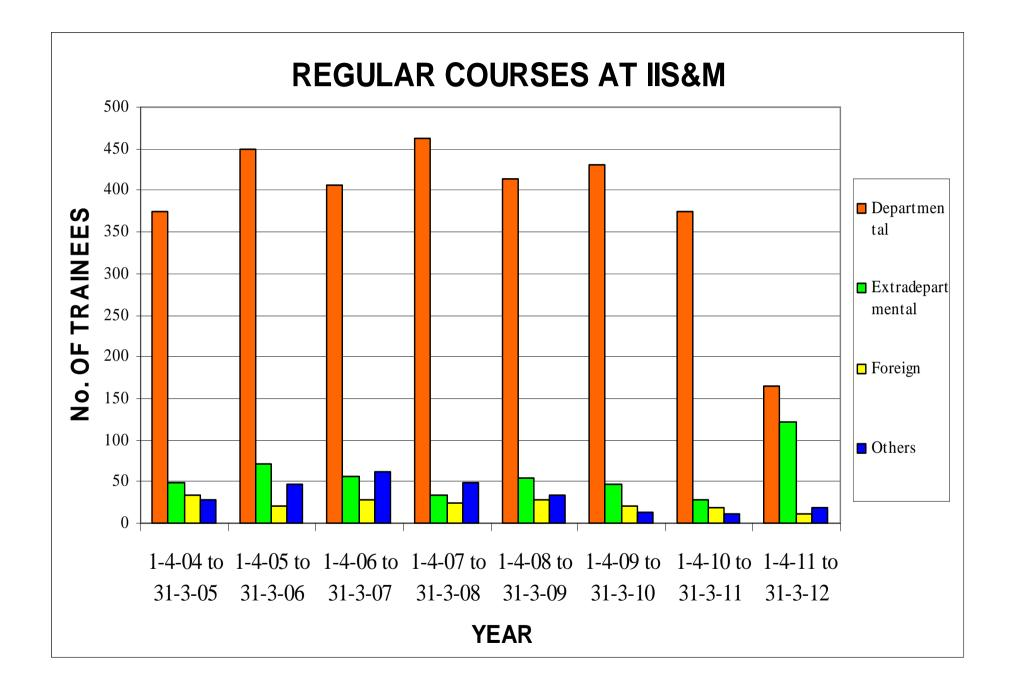
- Word Wide Web Creation for Spatial Data Dissemination
- Urban Planning & Land Administration
- Environment Management
- Space & Marine Geodesy

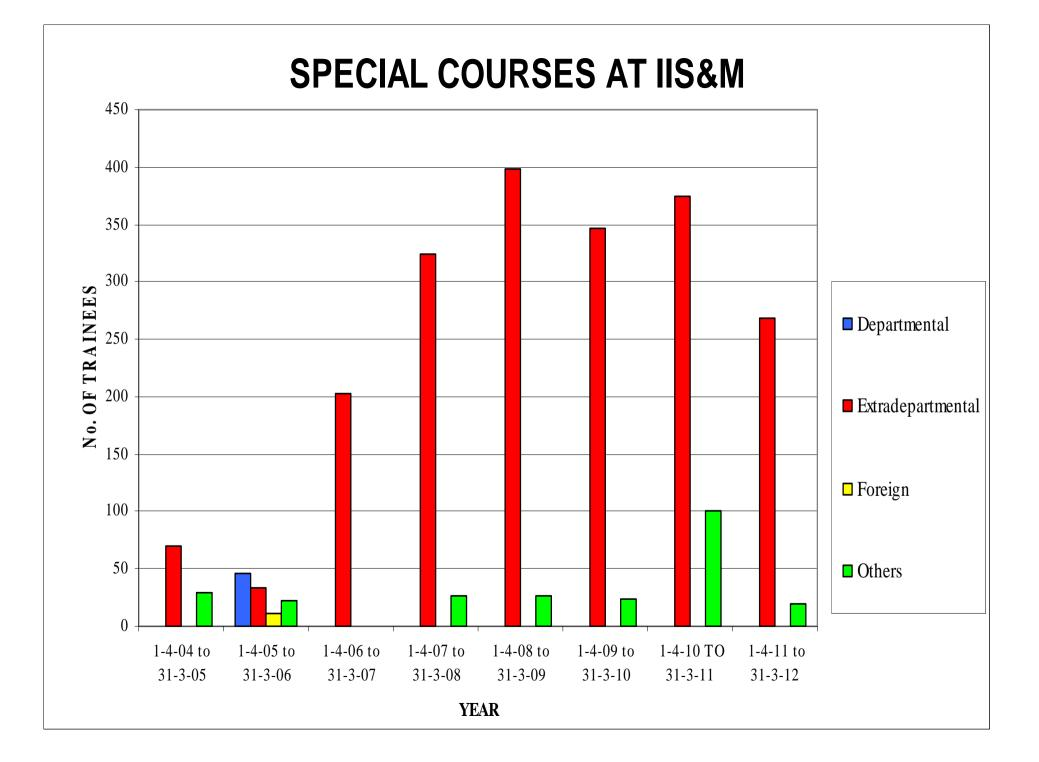
3.3 Mini Project

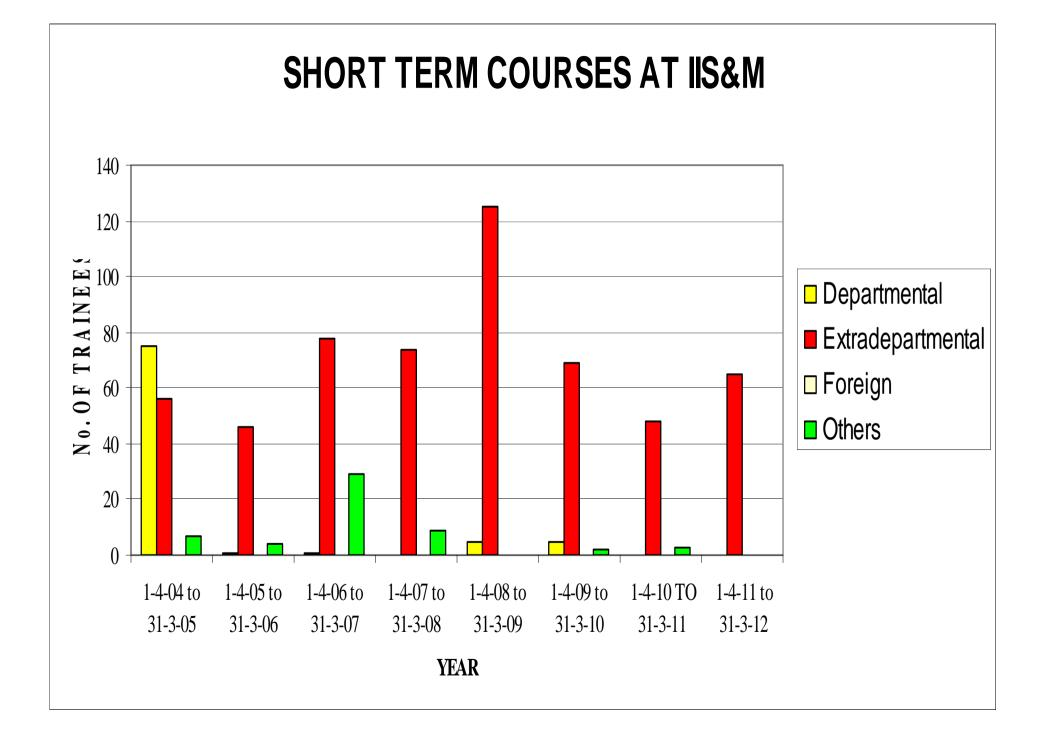
4 th SEMESTER

Final Project at any Industry practical

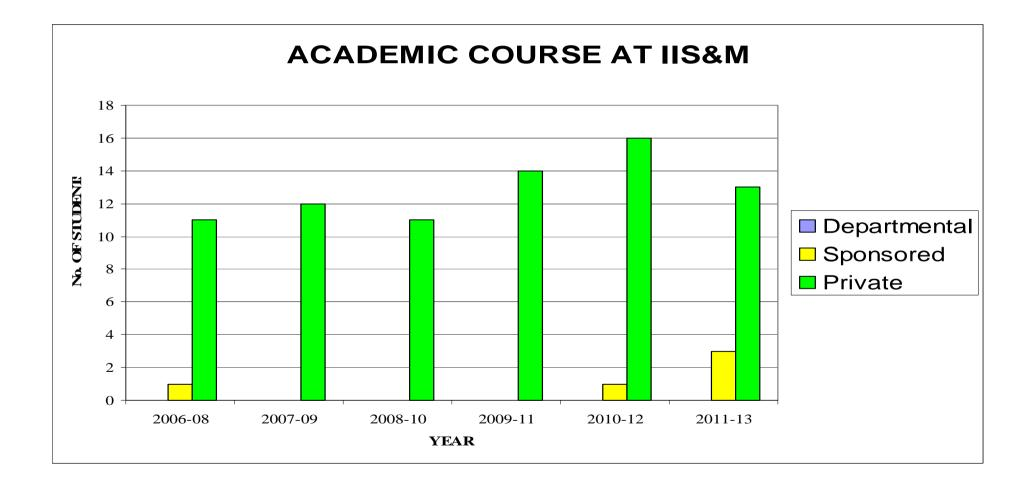








M.Tech. (Geomatics) conducted in colloboration with JNTU, Hyderabad since 2006 – No. of Students.



Courses undertaken by various organisations.

Solution of Cartographic Documents **DLR&S, West Bengal** Intelligence Bureau (MHA) **University of Kashmir ISRO**, Bangalore **BSF Indian Army Geology and Mining, Jharkhand AF Station, New Delhi** Section Se **University of Kashmir** IMD, New Delhi **Border Security Force Government of Afghanistan**



690 – Control and Detail Survey by GPS and Total Station

Singareni Collieries Revenue Department of Government of Mizoram ESSAR Oil Limited, Kolkata Archeological Survey of India Government of Nagaland Government of Meghalaya S.V. Polytechnic College, Bhopal **NHPC**, Faridabad **Geology and Mining, Dehra Dun DLR&S, West Bengal NRSC**, Hyderabad सण विभाग **NIT, Durgapur OIL India, Assam**



480 – Digital Photogrammetry & Remote Sensing

Army Head Quarters, New Delhi Government of Afghanistan ARC, Cabinet Secretary, New Delhi Osmania University NRSC, Hyderabad **JNTU**, Hyderabad



740 Advanced Course on GIS

National Atlas Thematic Mapping Organization Students from Universities **Govt of Mizoram and Sikkim**



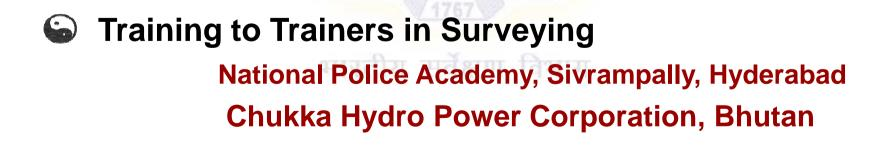
National Police Academy Singareni Collieries **Madras Cements University of Mumbai Kudremukh Iron Ore ITBP** L&RS, Gwalior **Oil India Limited Archeological Survey of India Atomic Energy** Various State Government Revenue Officials



Application of GIS for Land Use

Osmania University Bapatla Engineering College Bhadrak Institute of Engineering, Orissa Orissa Engineering College Muffakan jah Engineering College, Hyderabad IICT, Gandhinagar





Special Course on Role and Use of Geocoded Maps of Different Scales in Water Resources Andhra University G **Capacity Building under NUIS Scheme** Town and Country Planning Organization, New Delhi **Decision Makers Level** --- 3 batches Supervisory Level --- 3 batches **Operator Level** --- 3 batches **Orientation programme for IAS Officers and** probationers State Government of Punjab Andhra pradesh **Karnataka Orissa Kerala**

Seminar on Photogrammetry and Remote Sensing – An Overview for Policy Makers

> MD University, Rohtak Agriculture Engineering Department, Tamil Nadu ARC, Cabinet Secretary, New Delhi Department of Mining and Geology DLR&S, Andhra Pradesh DLR&S, Madhya Pradesh



भारतीय सर्वेक्षण विभाग



Special Course on GPS NATMO, Kolkata

Seminar on GPS and Total Station – Concepts and Applications

> DLR, Nagaland NLC Limited, New Delhi Forest Survey of India, Dehra Dun SAIL, Raurkela Shree Cements, Chennai Irrigation and CAD Department, Andhra Pradesh CMRI, Dhanbad NMDC

Training in Photogrammetry, GPS, GIS AP Survey Training Academy Defence Estates Organisation
Special Training in Photogrammetry
Yogi Vemana University
Training on Latest Survey Techniques Power Grid Corporation
Awareness Programme on Modern Surveying Methods
Central Government Water Board
AP Survey Training Academy DLR&S, Karnataka



Cadastral Survey

L&R, Government of Gujarat **DLRS, Government of Mizoram Government of Afghanistan through MEA Revenue Department of Lakshdweep**



Special Course Training in GPS Surveys

IRCON International Limited



भारतीय सर्वेक्षण विभाग

Seminar on Modern Survey Instruments and Techniques

Geology and Mining Department GSGS, Army Head Quarters



Special Course on GPS and Total Station

Irrigation and CAD Department, Andhra Pradesh Survey & Settlement, Tamil Nadu Survey & Land Records, Kerala

Special Course on Advanced Investigation Techniques

Irrigation and CAD Department, Andhra Pradesh

भारतीय सर्वेक्षण विभाग

Hostel Accommodation Available

	Furnished Rooms	Non Furnished / Ordinary	Ladies Rooms	Family Rooms	TOTAL
Mackenzie Hostel (Double Occupancy)	140	Nil	9	11	160
Lambton Hostel (Single)	Non A/C - 34	-	-	-	34
-do- (Single)	A/C - 5	-	-	-	5
-do- (Double)	A/C - 16	-	-	-	16

Need for Building Geospatial Capacity

- Development of skilled manpower
- Create adequate infrastructure for education/ training in Geospatial Science & Technologies
- Create Awareness about Geospatial Information among all stakeholders
- Build Individual and Institutional Capabilities
- Effectively Apply Geospatial Information for Governance, Business and Societal needs.

भारतीय सर्वेक्षण विभाग

<u>SPATIAL INFORMATION – FOR GOVERNANCE</u>

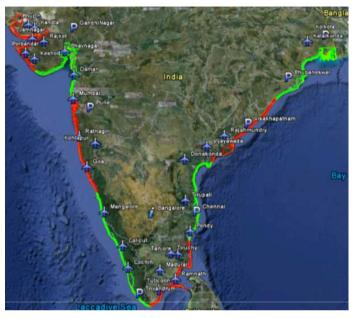
- Groundwater Prospects and Recharge Zone Mapping
- National Land Records Modernisation Programme (NLRMP)
- National Wastelands Mapping
- National Wetlands Inventory and Assessment
- Snow and Glaciers Studies
- Coastal Regulation Zone Studies
- Forecasting Agricultural output
- Assessment of Irrigation Potential
- National Agricultural Drought Assessment and Monitoring System
- Biodiversity Characterization
- National Urban Information System (NUIS)
- Forest Fire Response and Assessment
- Water Resources Information
- Space Based Information System for Decentralized Planning
- Natural Resources Census
- Flood Mapping and Monitoring
- Watershed Monitoring and Development
- Potential Fishery Zone (PFZ) Forecasting
- Defence Preparatory Planning
- Town & Country Planning
- Disaster Management
- Integrated Coastal Zone Management (ICZM)
- Encroachments Detection & Management

INTEGRATED COASTAL ZONE MANAGEMENT (ICZM)

Delineation of the **Hazard Line** along the entire coast of India is part of the many goals and objectives of the ICZM project








ICZM seeks, over the long-term, to balance environmental, economic, social, cultural and recreational objectives, all within the limits set by natural dynamics



ICZM - PROJECT HIGHLIGHTS

- 0.5 m elevation contour map upto a width of 7km on 1:10,000 scale to serve as base map.
- 3-D digital elevation model (DEM).
- Tidal data Analysis.
- Composite **Hazard Line** by overlaying Flood Line & Erosion Line.





ENCROACHMENTS



Identified encroachments can be easily removed



Spatial information helps in assessing the quantum of encroached land/water area



Types of Encroachments:

- Water Bodies in Urban / Rural Areas
- Forest Lands
- Govt. Lands
- Public Lands
- Mines
- Defence Lands / Cantonments
- Railway Lands
- Roads
- Private Lands

Challenges: Apathy, Lack of Awareness, Greed and Behavior as if there is no Tomorrow.

Regulatory Policies Governing Geospatial Sector:

- National Map Policy 2005
- Remote Sensing Data Policy 2011
- CRZ Notification 2011
- National Data Sharing and Accessibility Policy 2012
- . • .
- .
- .
- Right to Spatial Information Policy ??

"Strengthening Tomorrow's Future"



Thank You

http://soisti.ap.nic.in